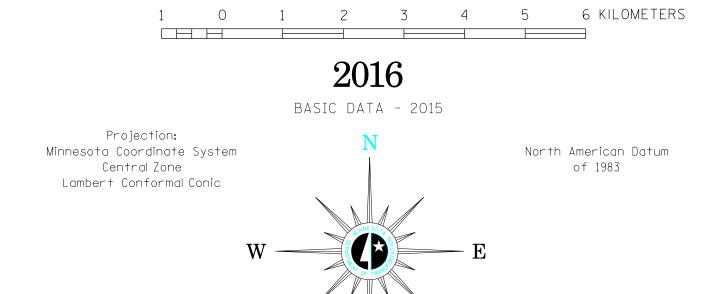
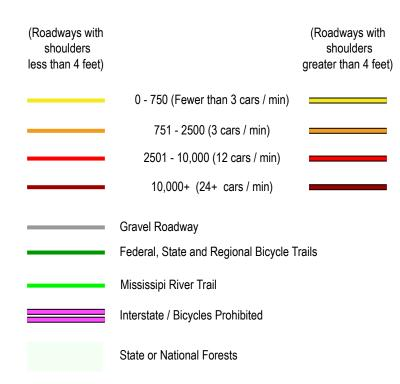


BICYCLE MAP CASS COUNTY MINNESOTA

MINNESOTA DEPARTMENT OF TRANSPORTATION OFFICE OF TRANSPORTATION SYSTEM MANAGEMENT SCALE



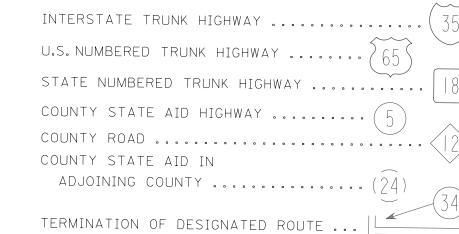
LEGEND



ROAD AND ROADWAY FEATURES

PROJECTED ROAD
GRADED AND DRAINED ROAD
SOIL SURFACE ROAD
GRAVEL OR STONE ROAD
BITUMINOUS ROAD
PAVED ROAD
DIVIDED ROAD
TRUNK HIGHWAY UNDER CONSTRUCTION
ROADS IN UNINCORPORATED COMPACTS, EXTENSIONS OF LOCAL ROADS (NOT F.A.S.) WITHIN MUNICIPALITIES AND
FRONTAGE ROADS
GRADE SEPARATION
FULL TRAFFIC INTERCHANGE
PARTIAL TRAFFIC INTERCHANGES INDICATING TRAFFIC MOVEMENT

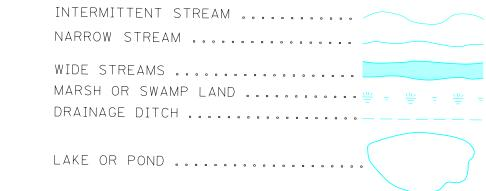
ROAD SYSTEM DESIGNATIONS



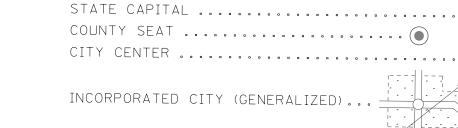
BOUNDARIES

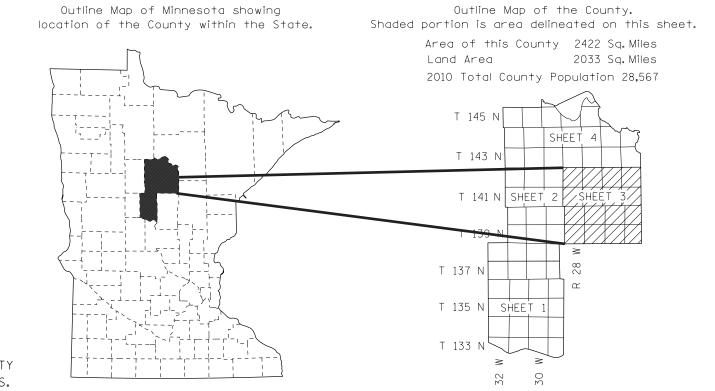
NATIONAL OR STATE
COUNTY
CIVIL TOWNSHIP
CONGRESSIONAL TOWNSHIP (U.S. LAND).
CORPORATE LINE
SECTION LINE
CONGESTED AREA
INDIAN RESERVATION

DRAINAGE



CITY CENTERS





GENERAL HIGHWAY MAP

SHEET 3 OF 4